## **APPENDIX B**




Plate B1. 1947 Aerial view of Colonial Hills neighborhood in Worthington (Campbell 2010a).



Plate B2. Smallest model house built in Colonial Hills neighborhood in Worthington, ca. 1943 (Campbell 2010a).



Plate B3. Largest model house built in Colonial Hills neighborhood in Worthington, ca. 1943 (Campbell 2010a).



Plate B4. Ca. 1943 streetscape view of Colonial Hills neighborhood in Worthington (Campbell 2010a).




Plate B5. Early twentieth century prefabricated metal Butler grain bin (Butler Manufacturing Company n.d.).



Plate B6. Early twentieth century example of a rigid frame structural steel frame for a prefabricated building (Butler Manufacturing Company n.d.).



Plate B7. Example of an early model of a prefabricated building designed by the Butler Manufacturing Company (Butler Manufacturing Company n.d.).



Plate B8. Ca. 1952 view of the Adelphi Covered Bridge approach (ODOT Photo Archive 2010a).



Plate B9. Ca. 1950 view of bridge on US 30 (Lincoln Highway) in Lisbon (ODOT Photo Archive 2010b).



Plate B10. Ca. 1953 view of bridge in Carroll County showing typical design elements and height clearance (ODOT Photo Archive 2010c).



Plate B11. Toll Plaza on Newly Constructed Ohio Turnpike, ca. 1955 (Ohio Turnpike Commission 2007).



Plate B12. Ca. 1968 view of I-275 and I-75 interchange in Warren County (ODOT Photo Archive 2010d).



Plate B13. Aerial view of Kirkmere neighborhood in Youngstown (City of Youngstown 2010).




Plate B14. International-style, ca. 1961 Kingsbury School, 315 S. 6th Street, in Ironton (Old Ohio Schools 2010).



Plate B15. International-style, ca. 1959 Lawrence Street School #2 at N. Seventh Street in Ironton (Old Ohio Schools 2010).



Plate B16. International-style McBroom Junior High School, built in 1953, 1956, 1963, and 1966, in St. Mary's, Auglaize County (Old Ohio Schools 2010).

Plate B17. International-style, ca. 1954 Overlook School at 524 Broad Street in Wadsworth, Medina County (Old Ohio Schools 2010).



Plate B18. 1952 advertisement for General Electric dishwashers (Retro Renovation 2010a).



Plate B19. 1954 advertisement for Westinghouse appliance centers (Retro Renovation 2010a).



Plate B20. 1963 advertisement for Frigidaire built-in appliances (Retro Renovation 2010b).



Plate B21. 1952 advertisement for Speed Queen washing machines (Retro Renovation 2010a).



Plate B22. 1964 advertisement for Eljer bathroom fixtures (Retro Renovation 2010b).



Plate B23. 1952 advertisement for Sloane floor and wall coverings (Retro Renovation 2010a).

LOANE FLOOR AND WALL TILE



Plate B24. 1952 advertisement for Youngstown Kitchen modular steel kitchen cabinets (Retro Renovation 2010a).

Plate B25. 1952 advertisement for Youngstown Kitchen modular steel kitchen cabinets (Retro Renovation 2010a).



Plate B26. 1962 advertisement for Youngstown Kitchen built-in steel kitchen cabinets (Retro Renovation 2010b).



Plate B27. Ca. 1965 advertisement for Youngstown Kitchen steel kitchen cabinets



Plate B28. Article in Ohio Architect, February 1958 Showing Glued Laminated Timber Arches used in St. Patricks of Heatherdowns, Toledo, Ohio, by Architects Munger, Munger & Associates.



Plate B29. Advertisement in Ohio Architect, October 1954 for architectural concrete construction by the Portland Cement Association


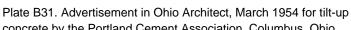



Plate B30. Advertisement in Ohio Architect, May/June 1970 for Precast Concrete Panels by the Marietta Concrete Company, Marietta, Ohio.



Concrete Tilt-up Construction Is Quick and Economical for Any Type Building One of the fastest-growing building methods is concrete tilt-up construction. In this method, concrete walls are cast flat, usually right on the concrete floor, in edge forms and then tilted up into position with hoists or power cranes. Tilt-up is adaptable to a wide range of uses and architectural effects. It is speedy, econconstruction for almost any type of building. Concrete tilt-up structures can be designed to conform with building codes. They're firesafe, decayproof, easily maintained and serve a life-time at low annual cost under exposure to any anticipated forces, climates or conditions of use. For more information get your free copy of a 32-page, illustrated booklet, "Tilt-up Construc-tion." Distributed only in the U. S. and Canada.





Created in CoreIDRAW X3, 08-30-2010





Plate B33. Ca. 1970 view of Woolco Store parking lot and façade at Graceland Shopping Center in Clintonville (Pleasant Family Shopping 2009).




Plate B34. Aerial View of O'Neil-Sheffield Shopping Center, Elyria, Ohio In Ohio Architect, August 1995 by architects Weinberg and Teare.



Plate B35. Logo signage in ca. 1970 at Graceland Shopping Center in Clintonville (Campbell 2008).




Plate B36. Architect Melvin C. Frank's ca. 1953 rendering for Graceland Shopping Center in Clintonville (Campbell 2008).



Plate B37. Aerial view of Graceland Shopping Center in Clintonville nearing completion in 1954, taken from the Citizen Journal Photo Archives at the Grandview Public Library, Grandview, Ohio (Campbell 2008).

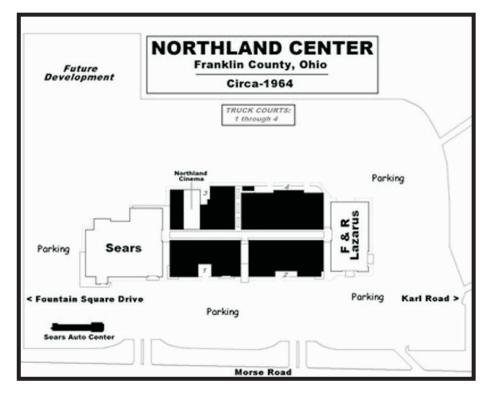


Plate B38. Ca. 1964 site plan for Northland Shopping Mall near Columbus (Mall Hall of Fame 2008a).




Plate B39. Ca. 1970 photograph of the modernist Sears façade at Northland Shopping Mall near Columbus (Mall Hall of Fame 2008a).

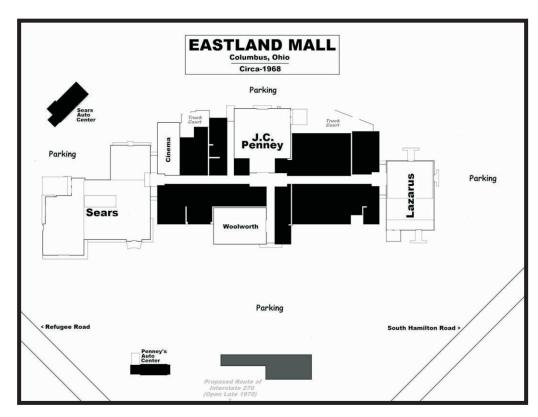


Plate B40. Ca. 1968 site plan for Eastland Mall near Columbus (Mall Hall of Fame 2008a).



Plate B41. Undated aerial photograph of Eastland Mall near Columbus (Mall Hall of Fame 2008a).

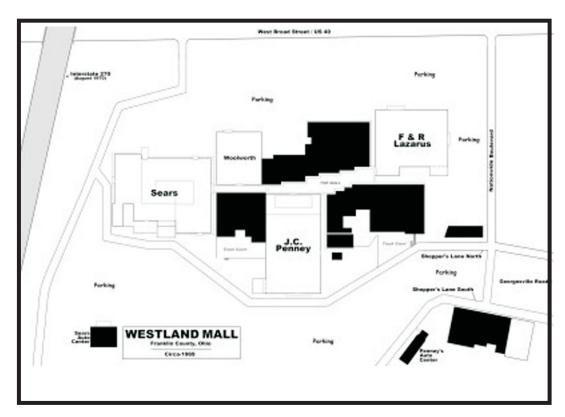


Plate B42. Ca. 1969 site plan for Westland Shopping Mall near Columbus (Mall Hall of Fame 2008a).



Plate B43. Ca. 1962, one-story, two-storefront building at 13234-13238 Cedar Road in Cleveland Heights. (Showcase.com, 2010)



Plate B44. N. Court Street in downtown Medina in ca. 1961. (Cleveland State University, Michael Schwartz Library Special Collection, the Cleveland Press Collection, Cleveland Memory Project 2010).



Plate B45. Ca. 1955, International-style former bank at 11173 Reading Road in Cincinnati. (Gray & Pape, Inc.)



Plate B46. Libbey-Owens-Ford headquarters building, completed in 1960, at 811 Madison Street in downtown Toledo (University of Toledo Libraries Canaday Center 2007a).



Plate B47. Fiberglass Tower, completed in 1969, at 200 N. St. Clair Street in downtown Toledo (Skyscraper City 2010).




Plate B48. 1969 Aerial View of Steel Truss Bridge in Cuyahoga County (ODOT Photo Archive 2010e).



Plate B49. 1969 Aerial View of Cuyahoga County Interstate (ODOT Photo Archive 2010f).



Plate B50. 1969 Bridge work in Akron (ODOT Photo Archive 2010g).






Plate B52. I-270 in Franklin County on June 23, 1970 (ODOT Photo Archive 2010i).

Plate B53. Ca. 1966 view of Sandusky Bay Bridge (ODOT Photo Archive 2010j).




Plate B54. Ross County Bridge on US 50 in 1965 (ODOT Photo Archive 2010k).



Plate B55. Athens County Bridge in 1961 (ODOT Photo Archive 2010l).



Plate B56. Ca. 1964 Tower at Erieview at 1801 E. 9th Street, an urban renewal project in downtown Cleveland. (Shawn Hoefler, Clevelandskyscrapers.com, 2010)





Plate B57. Site of the 1970 shootings at Kent State University, now listed in the National Register of Historic Places (Seeman et al. 2008).




Plate B58. Ca. 1965-1967 Jerome Library at Bowling Green State University, designed by state architect Carl E. Bentz (McCormick 2001:160).




Plate B59. Ca. 1966-1968 Saddlemire Student Services Building at Bowling Green State University, designed by Toledo architects Sanborn, Steketee, Otis & Evans (McCormick 2001:161).



Plate B60. Advertisement by Betts Built Homes, Inc., for new housing construction in Worthington (Campbell 2010a).

Plate B61. House Type A Elevation and Floor Plan published by the Federal Housing Administration in 1936 (Ames and McClelland 2002:61).



Plate B62. Ca. 1947 Cape Cod house in Bloomfield. (Gray and Pape, Inc.)



Plate B63. Ca. 1967 ranch house in New Lebanon. (Gray and Pape, Inc.)



Plate B64. Ca. 1965 split level house in Columbus. (Gray and Pape, Inc.)





Plate B65. Ca. 1960 split level house in Oxford. (Gray and Pape, Inc.)



Plate B66. Ca. 1965 William and J. Preston Levis Development Park in Perrysburg (University of Toledo Libraries Canaday Center 2007b).



Plate B67. Ca. 1962 Light Industrial Building at 835 Sharon Drive, Westlake (Showcase.com 2010a).




Plate B68. Ca. 1957 Montgomery Ward's building Portsmouth (Pleasant Family Shopping 2009).



Plate B69. Ca. 1972 strip shopping center at Bagley Plaza, 404-424 W. Bagley Road, Berea (Showcase.com 2010b).

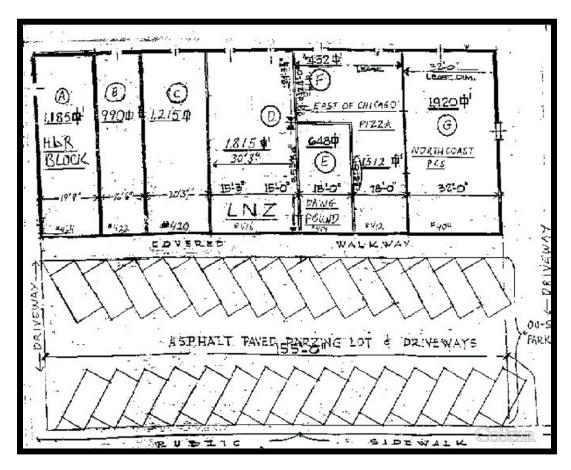


Plate B70. Site plan for ca. 1972 strip shopping center at Bagley Plaza, 404-424 W. Bagley Road, Berea (Showcase.com 2010b).

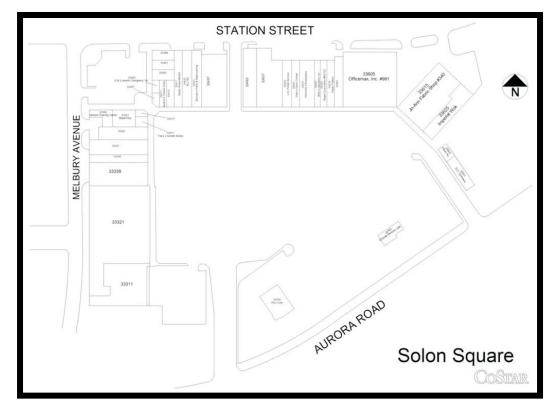


Plate B71. Site plan for ca. 1958 strip shopping center at 33311-33631 Aurora Road, Solon (Showcase.com 2010c).



Plate B72. Ca. 1958 strip shopping center at 33311-33631 Aurora Road, Solon (Showcase.com 2010c).

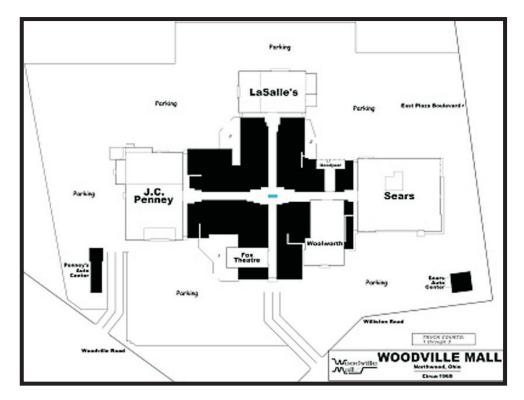


Plate B73. Site plan for Woodville Mall in Northwood (Mall Hall of Fame 2008b).




Plate B74. The Christopher Inn, 300 E. Broad Street, Columbus (Campbell 2010b).



Plate B75. Kahiki Restaurant, Columbus, Ca. 1965 Postcard (Humuhumu's Critiki 2010).




Plate B76. Representative example of Sohio Gas Station (Hitchcock and Johnson 1995:121).




Plate B77. Ca. 1969 Butternut Elementary School in North Olmsted (McCormick 2001:78).




Plate B78. Ca. 1969 Mariemont High School, designed by Jack E. Hodell (McCormick 2001: 116).



Plate B79. Robinson Lab at Ohio State University in 1961 (The Ohio State University Photo Archives 2010).



Plate B80. Morrill and Lincoln Tower construction at Ohio State University in 1966 (The Ohio State University Photo Archives 2010).



Plate B81. Ca. 1951 Ohio State University Hospital, 775 Park Street, Columbus (Campbell 2010c).




Plate B82. Ca. 1950 view of the Terrace Plaza Hotel, Cincinnati (Fein 2009).



Plate B83. Andrews Library at College of Wooster (CardCow.com 2010).



Plate B84. Richland County Courthouse, Mansfield (Rootsweb.com 2010).




Plate B85. 1948-1949 Weltzheimer/Johnson House, Oberlin (Wikipedia 2010, Oberlin College, Allen Memorial Art Museum.)




Plate B86. 1949-1950 Park Synagogue, Cleveland Heights (Goldberg 1986).



Plate B87, 1966-1970 Ohio Historical Society (Ohio Historical Society, Archives Library).




Plate B88. White Tower restaurant, Dayton (Jackie and Sculle 1999:38).



Plate B89. Frisch's Big Boy restaurant sign, Columbus (Dipity.com 2010).



Plate B90. Ca. 1959 East Ohio Building at 1717 East Ninth Street, Cleveland (Shawn Hoefler, Clevelandskyscrapers.com, 2010)



Plate B91. Ca. 1968 office building at 5 Severance Circle, Cleveland Heights (Showcase.com 2010d).



Plate B92. Ca. 1960 advertisement for Gold Bond vinyl-surfaced gypsum wallboard (Retro Renovation 2010b).



Plate B93. Ca. 1960 advertisement for wood grain finished wallboard (Retro Renovation 2010b).



Plate B94. 1952-1953 Park of Roses at 3923 North High Street, Columbus (Columbus Recreation and Parks Department 2010).



Plate B95. American Rose Society Headquarters at Park of Roses, Columbus (Campbell 2010d).